Naval Information Warfare Center



### **HELO Weather**

Email: mcm.weather.forecaster@usap.gov Iridium: 00 8816 7632 0030 Duty Forecaster: x42524 Briefing Counter: x43353

**McMurdo Weather** 

Date (L): Wednesday 25 November 2020

Brief Time (L): 0615

Briefing Number: 11-19

FCSTR: John Meyer

#### **REGIONAL SUMMARY**

Weak high pressure remains in place today, continuing the flow of NW winds down McMurdo Sound. As the next large low pressure system begins to drop into the Ross Sea from Cape Adare, cloud cover ahead of the system will slowly increase today. Winds will be generally light across the area, even aloft, but the moist flow from the open water to the north will occasionally make itself known in the form of a few low clouds. Lingering fog from the overnight hours will burn off as the morning continues.

#### HAZARDS

Light turbulence due to speed shear in lower levels of exposed locations. Light icing at elevated locations due to possible cap clouds from moist flow encountering mountain tops.

#### LATEST MCMURDO OBSERVATION

METAR ZCMA 241623Z AUTO 06007KT 030V090 9999 SKC M05/M07 A2921 RMK AO1 SLP895 GRID23007KT 200V260=

#### **RUNWAY TAFS**

TAF NZFX 241459Z 2415/2515 (2504/2604NZDT) VRB04KT 9999 VCFG FEW015 FEW025 FEW120 QNH2918INS TEMPO 2415/2420 (2504/2509) 0800 FZFG BECMG 2501/2503 (2514/2516) 30009KT 9999 NSW SCT015 QNH2915INS GRID11009KT TEMPO 2510/2515 (2523/2604) 16005KT 0800 FZFG SCT010 GRID33005KT

#### MCMURDO HELIPAD FORECAST (VALID TIME: 25/0600L - 25/1800L)

SFC WIND (TRUE): 35009G19KT SFC VISIBILITY (SM): UNRES SKY CONDITION (AGL): FEW010 FEW030 SCT200 MIN ALSTG: 2911INS HAZARDS: LGT TURBC SFC-030

### SITE & AREA FORECASTS (VALID TIME: 25/0600L - 25/1800L)

#### MT NEWALL

SFC WIND (TRUE): VRB03KT SFC VISIBILITY (SM): UNRES TEMPO 2 – 4 BR 10-14L SKY CONDITION (AGL): SCT120 TEMPO SCT000 SCT120 10-14L MIN ALSTG: 2876INS HAZARDS: LGT ICG SFC-010 10-14L

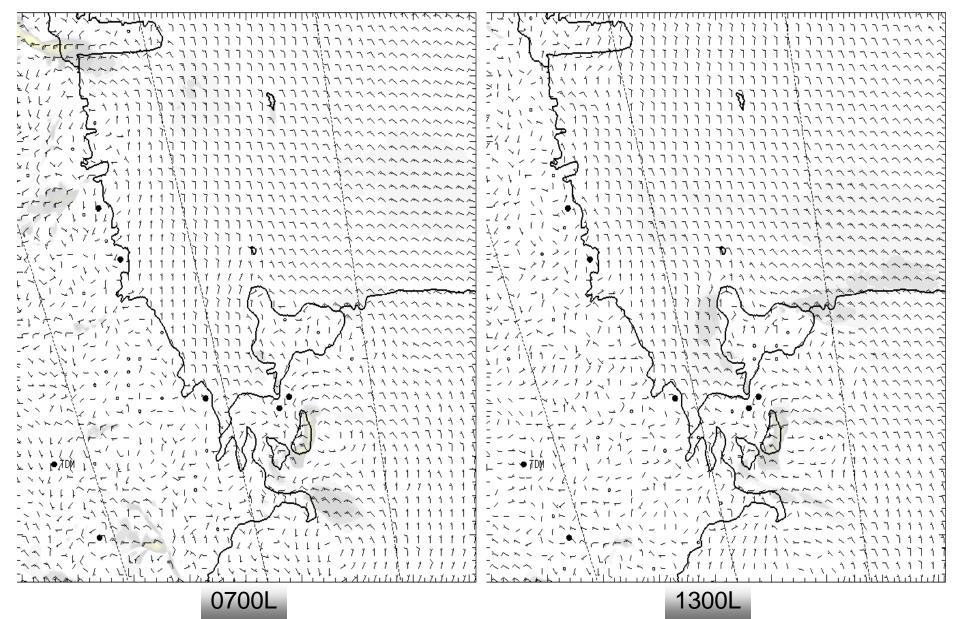
#### NORTH EGT

SFC WIND (TRUE): VRB05KT SFC VISIBILITY (SM): UNRES SKY CONDITION (AGL): FEW030 SCT200 MIN ALSTG: 2905INS HAZARDS: NIL

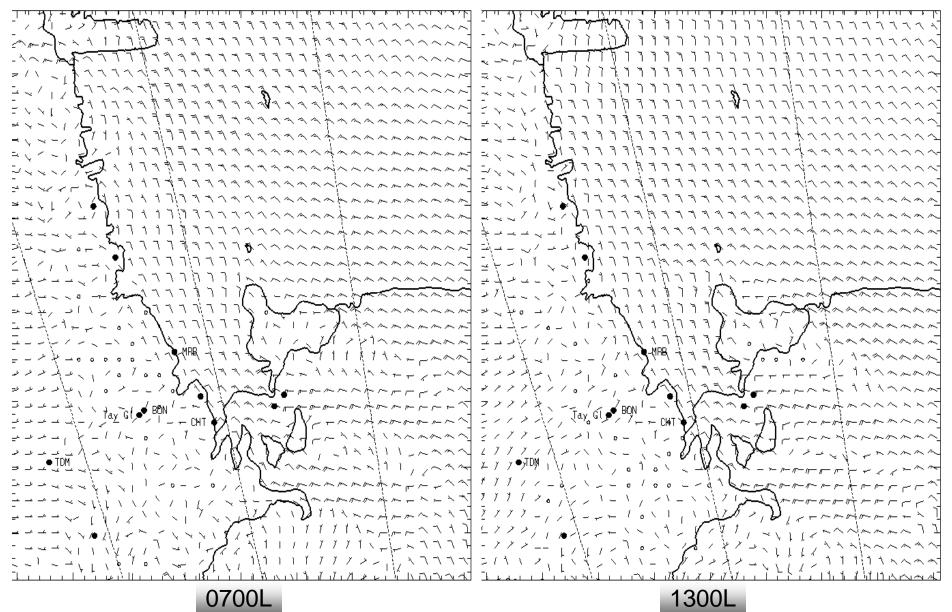
### NIGHT AREA OUTLOOKS (VALID TIME: 25/1800L - 26/0600L)

NIL

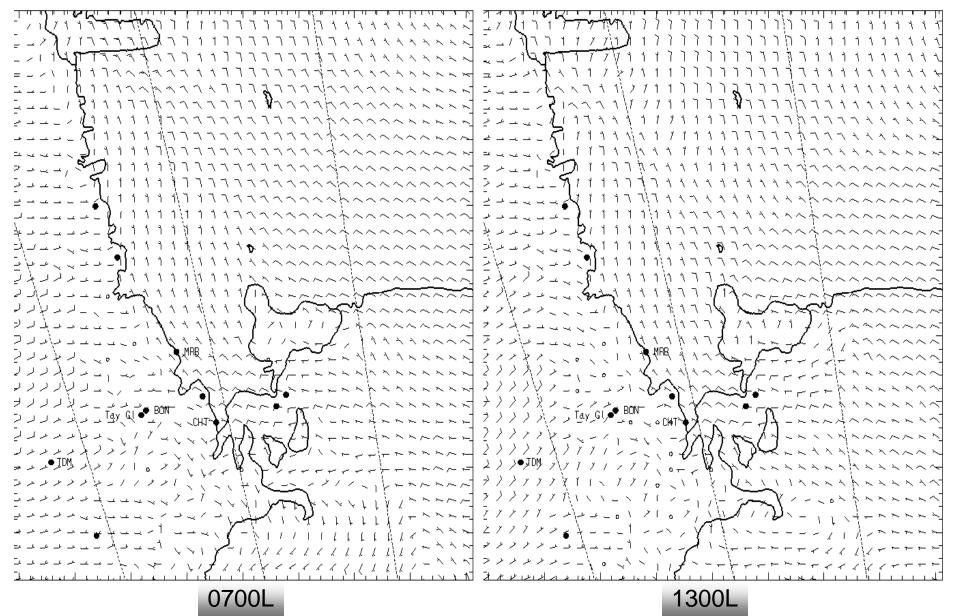
## SFC



# 1,000 ft AGL



# 3,000 ft AGL



## 5,000 ft AGL

