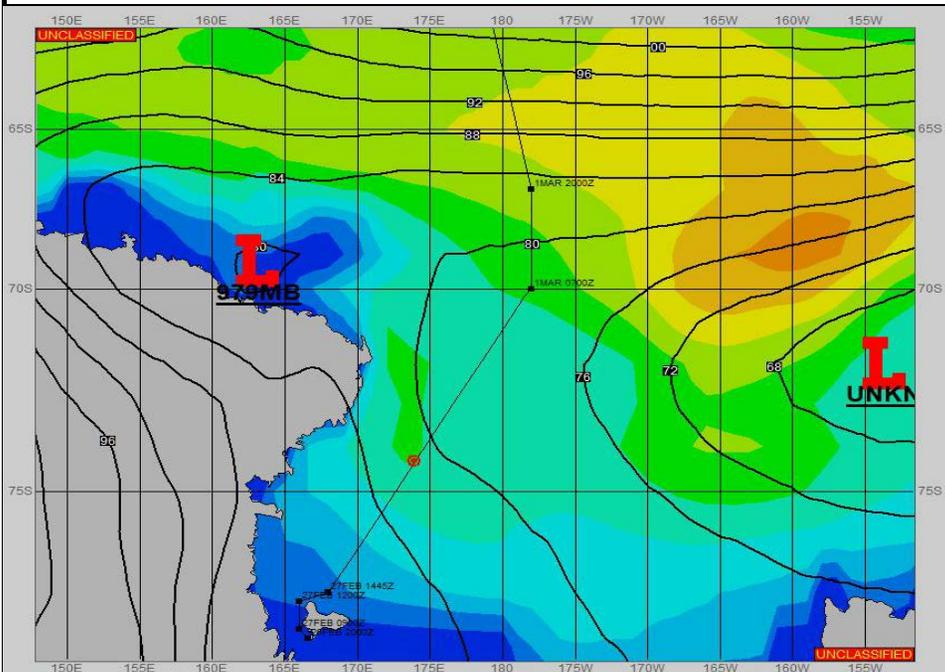



Ref A: MOVREP 26 FEB 2022

Ref B:

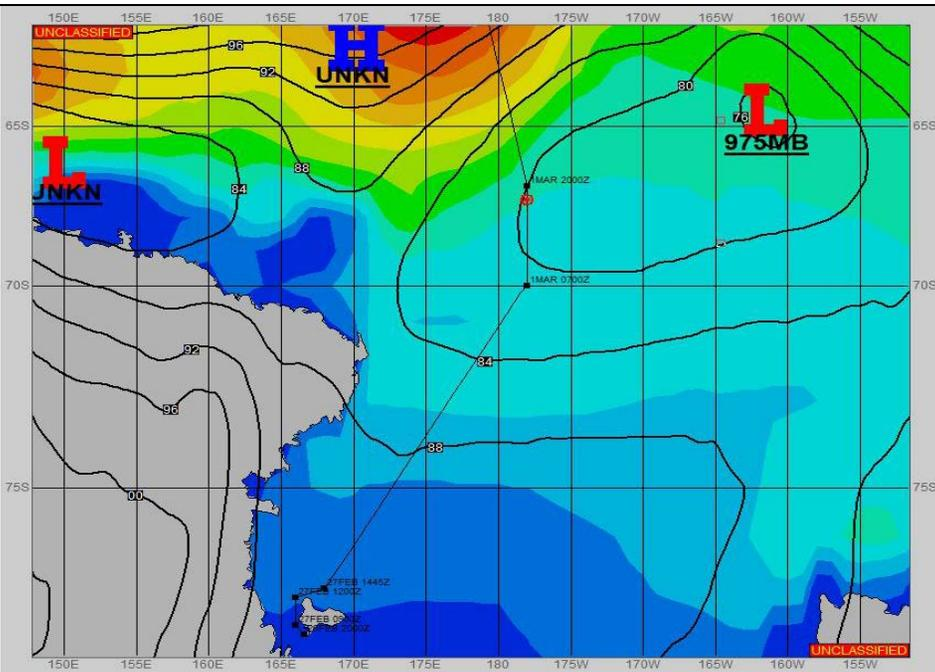
**SURFACE ANALYSIS 28-Feb-2022 06Z**



Seas (FT)



**SURFACE FORECAST 1-Mar-2022 18Z**



**METSIT 06Z 28-Feb** WEST-EAST TROUGH OF LOW PRESSURE EXTENDING ROUGHLY ALONG 68S-72S AXIS. TROUGH SPLITS WITH EASTERN LOW CONTINUING EAST, AND 979MB LOW NEAR 69S 163W DEEPENING AND MOVING EAST-NORTHEAST. WINDS INCREASE BY 01/1800Z FROM THE SOUTHWEST, AND SEAS RISE UNDER THE TIGHTENED PRESSURE GRADIENT BETWEEN THE 975MB LOW CENTERED NEAR 65S 162W AND STRONG HIGH PRESSURE TO THE NORTHWEST.

**FORECASTER NOTES**

VALID TIME	28-Feb 12Z	28-Feb 18Z	1-Mar 00Z	1-Mar 06Z	1-Mar 12Z	1-Mar 18Z	2-Mar 00Z	2-Mar 06Z
SKY CONDITION	CLOUDY	CLOUDY	MOSTLY CLOUDY	CLOUDY	CLOUDY	CLOUDY	MOSTLY CLOUDY	MOSTLY CLOUDY
WEATHER	FOG	NONE	NONE	NONE	FOG	FOG	FOG	NONE
VISIBILITY (NM)	3 - 5	UNRESTRICTED	UNRESTRICTED	UNRESTRICTED	3 - 5	1 - 3	2 - 4	UNRESTRICTED
SFC WINDS (DIR & KTS)	E 10-15	NE 10-15	NE 5	NE 5-10	S 5	SW 20-25 GUST 35	SW 20-25	SW 10-15
SFC MAX/MIN (°C)	-1/-3			0/-2				
SST RANGE (°C)	0/-1			1/0				
SEAS (DIR & FT)	SE 6-8	SE 5-7	SW 5-7	NW 6-8	W 6-8	W 7-9	W 10-13	W 11-14
ICE ACCRETION	LIGHT	LIGHT	LIGHT	LIGHT	NIL	LIGHT	LIGHT	NIL