AMPS* Update – June 2007

Kevin W. Manning Michael G. Duda Jordan G. Powers

National Center for Atmospheric Research (NCAR)**
Boulder CO, USA

http://www.mmm.ucar.edu/rt/amps

* AMPS is funded by the National Science Foundation, Office of Polar Programs

** NCAR is sponsored by the National Science Foundation

Antarctic Mesoscale Prediction System

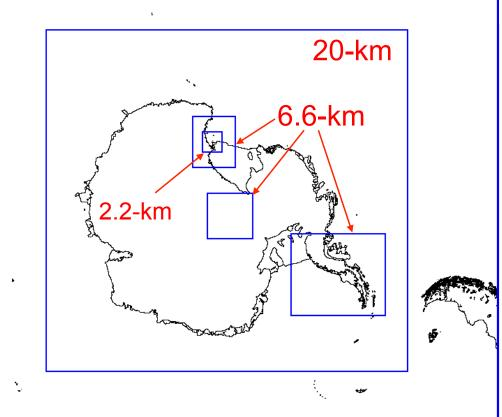
- Real-time NWP guidance over Antarctica for:
 - Support of forecast efforts for Antarctic logistics and science
 - Primary users: forecasters in support of US Antarctic
 Program (USAP) flight operations
 - Support of research and education
 - Antarctic meteorology
 - Meteorological modeling and analysis
- Primary collaborators:
 - NCAR Mesoscale and Microscale Meteorology Division
 - The Ohio State University Byrd Polar Research Center

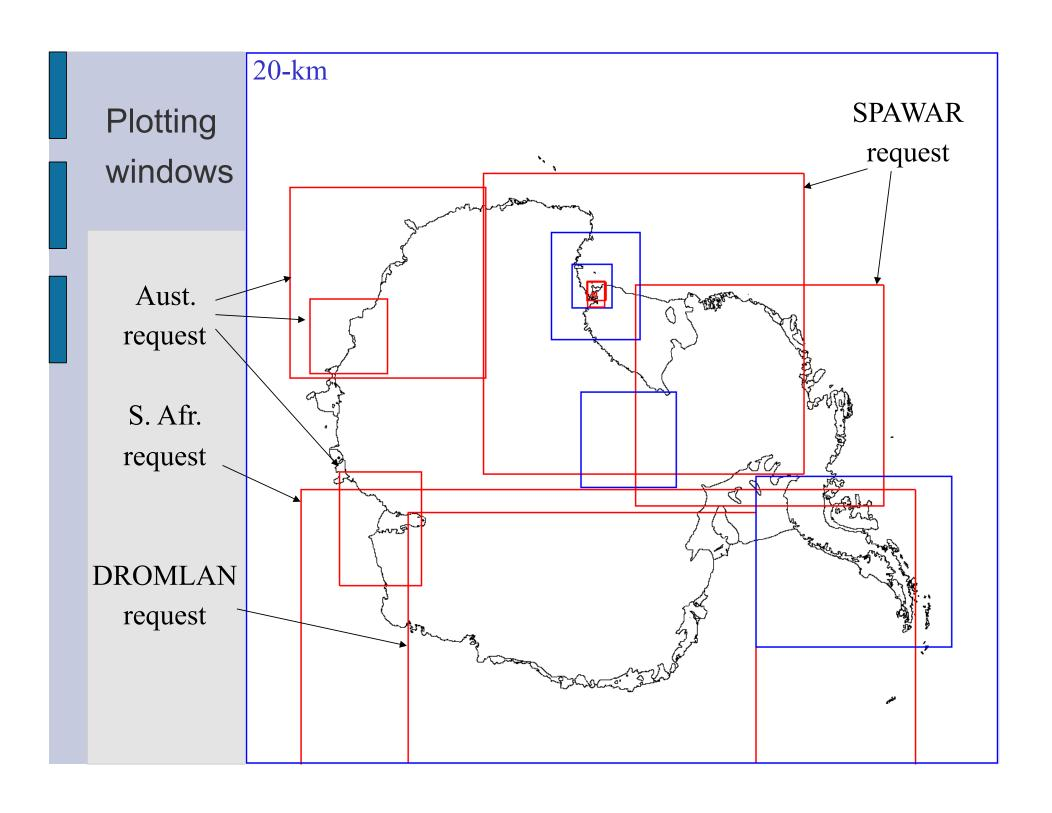
AMPS Models

- NCAR's research models MM5 and WRF
- Models initialized at 00Z and 12Z daily
- WRF-VAR 3D-variational analysis used for data assimilation at initialization (D. M. Barker)
- Model forecasts run out to 5 days
- Dedicated Linux cluster
 - 64 2-processor Opteron nodes
- Model products posted to AMPS web pages
 - http://www.mmm.ucar.edu/rt/amps

Six Computational grids:

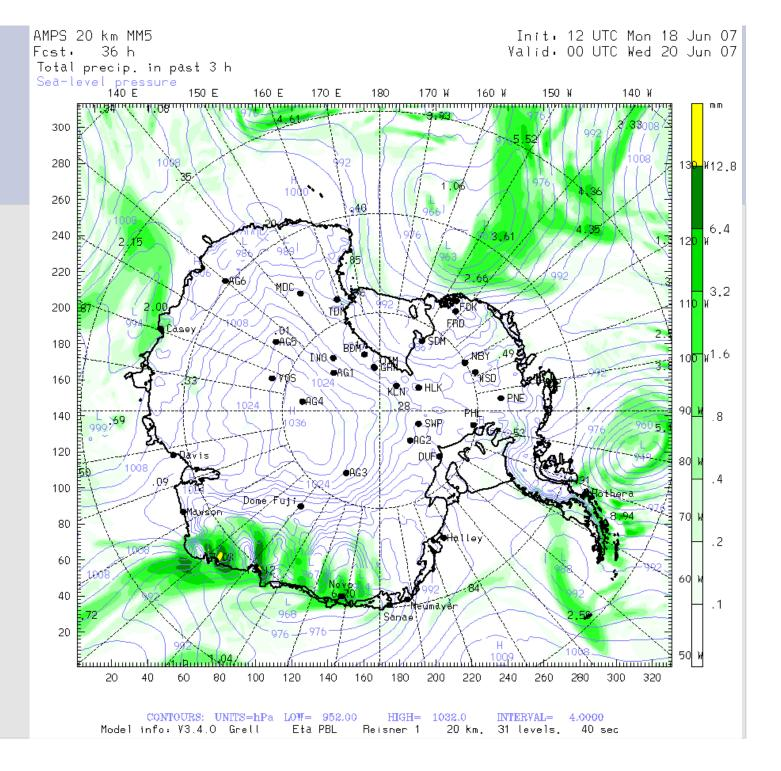
- 60-km to 5 days
 - Antarctica and oceans
- 20-km to 5 days
 - Continental coverage
- 6.6-km to 36 hrs
 - Pole, peninsula, W. Ross
- 2.2-km to 36 hrs
 - Ross island
- Drop-in 1-way nests





Horizontal maps

E.g. SLP & 3-hr precip



Skew-T diagrams

E.g.:
Neumayer
forecast
sounding

AMPS 20 km MM5

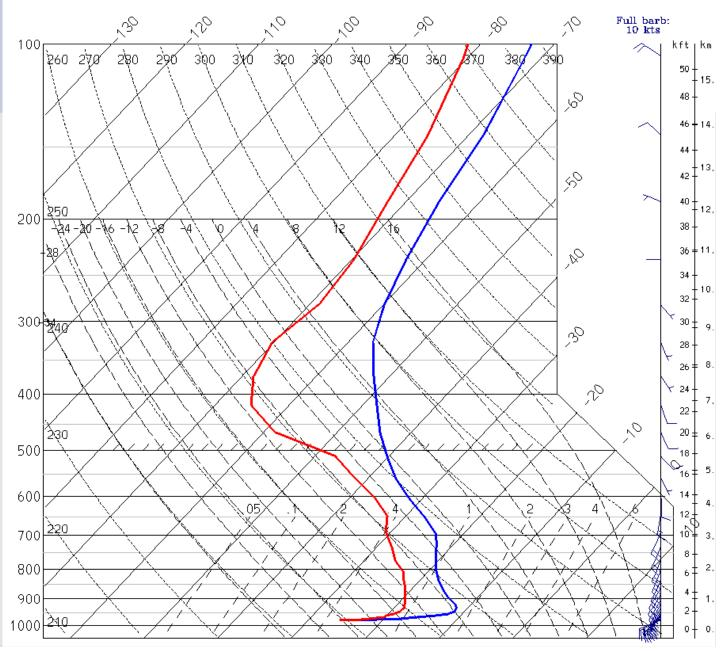
Fcst. 36 h

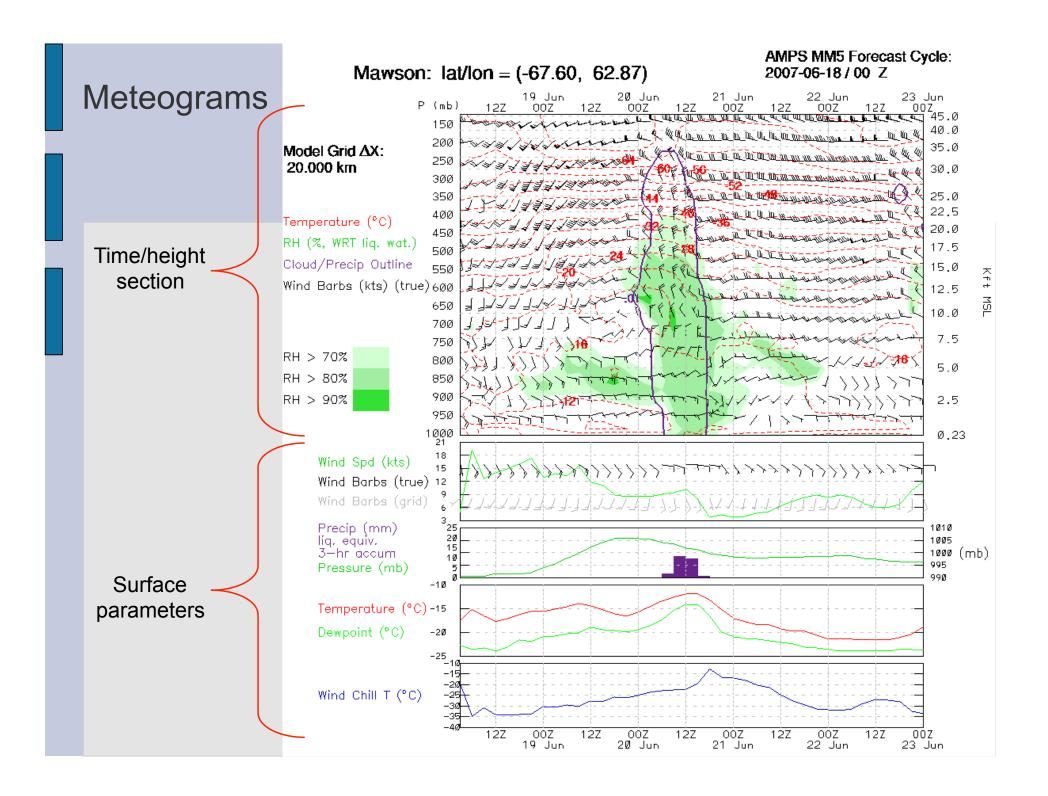
Temperature

x,y=184.16, 38.36 lat,lon=-70.65, -8.25

Dewpoint temperature

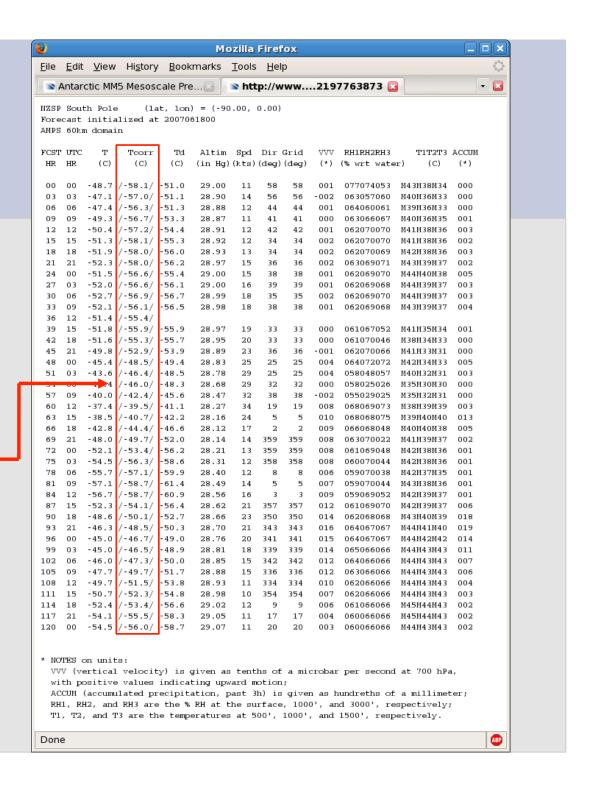
X,y=184.16, 38.36 lat,lon=-70.65, -8.25





Tables:

- E.g.: South Pole time-series
- New this year:
 - Temperature bias correction at pole
 - But see M. Duda talk on other methods







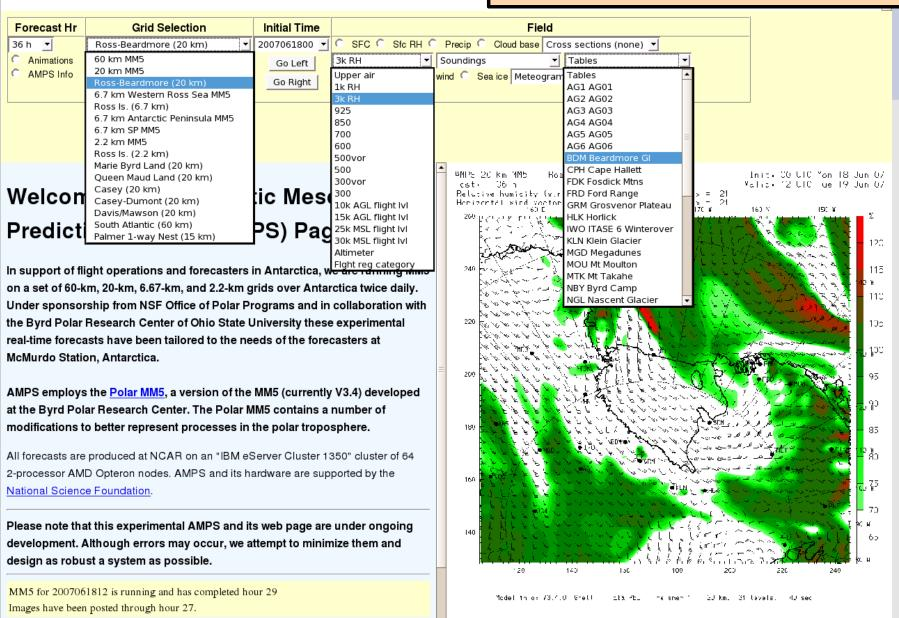






http://www.mmm.ucar.edu/rt/amps

- 13



International Users

- Active interaction with NCAR
 - United States
 - Italy
 - Germany
 - Australia
 - United Kingdom
 - Austria
 - South Africa
 - Chile

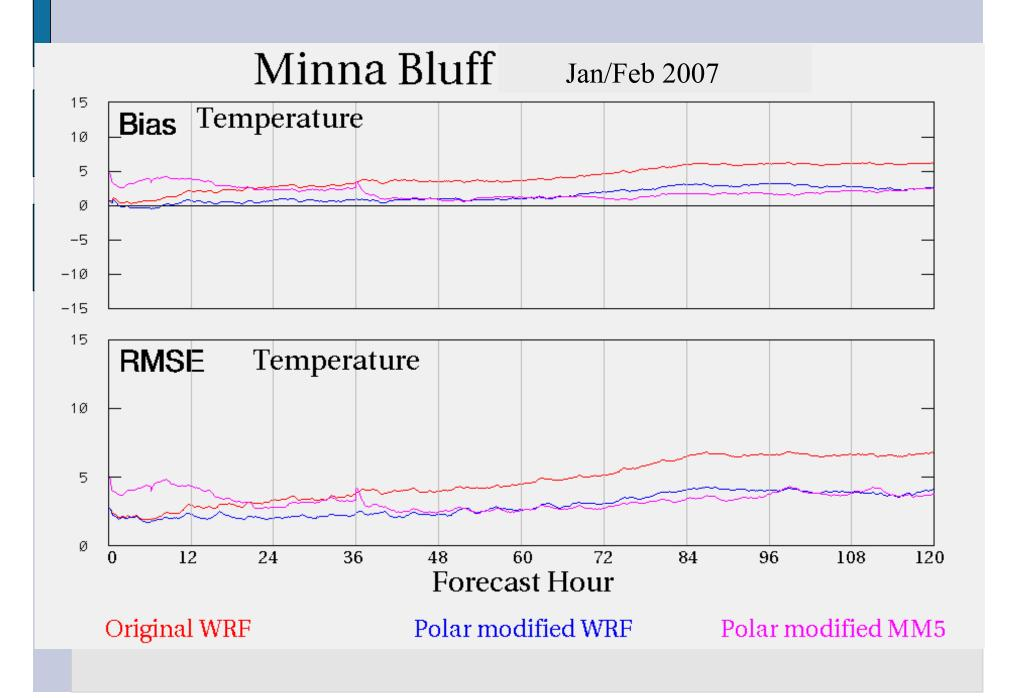
- Consistent AMPS web page hits:
 - -Japan
 - New Zealand
 - Argentina

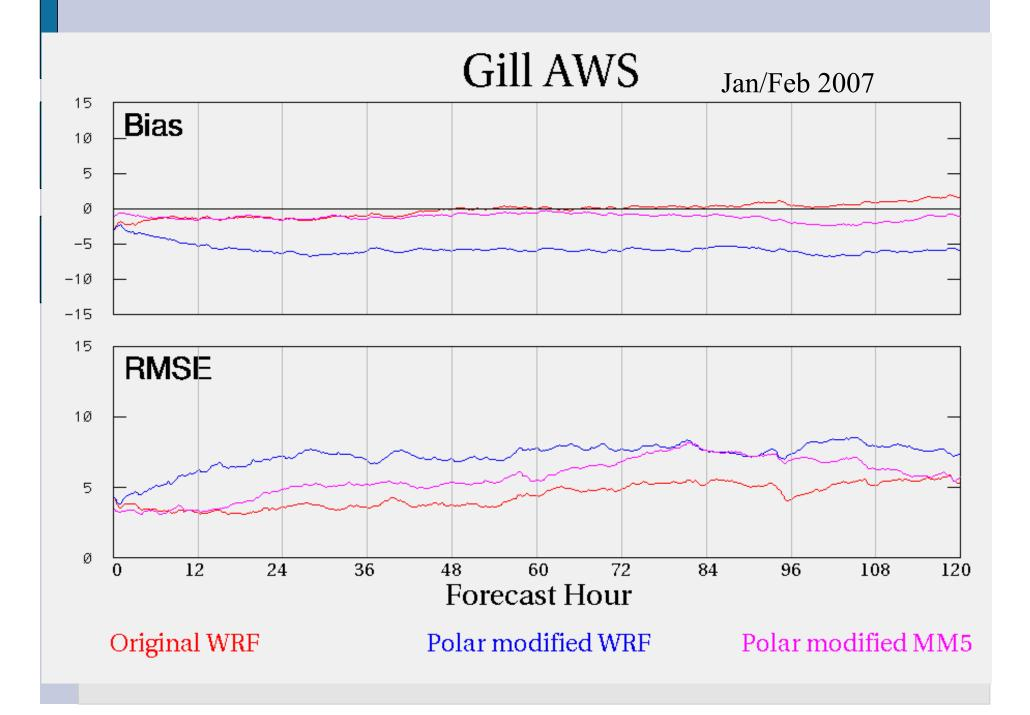
Recent AMPS Developments

- WRF Version 2.2 implementation
 - New WRF Preprocessing System (WPS)
 - ½° NCEP GFS for first-guess and boundary conditions
- Testing of polar modifications for WRF
- Archive reprocessing

Polar modifications to WRF

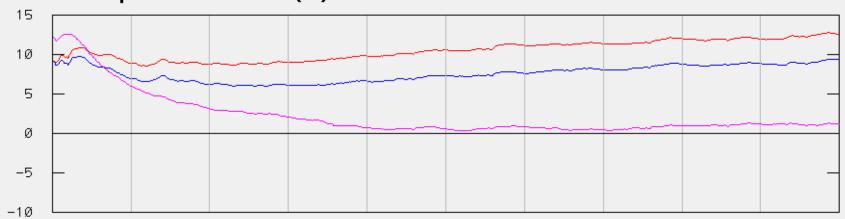
- Developed at OSU-BPRC
 - Surface processes over ice sheets
 - Details in subsequent Bromwich and Hines presentation
- Testing in Antarctica



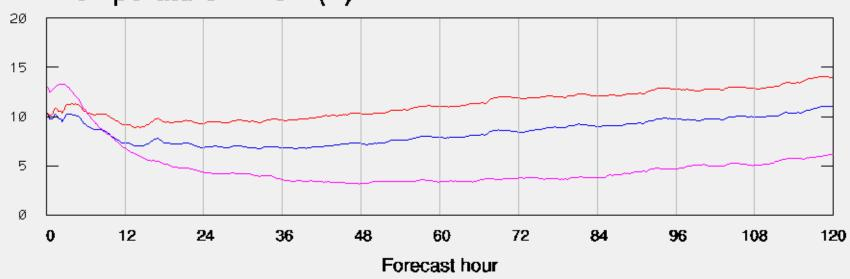


Henry AWS April 2007

Temperature bias (K)



Temperature RMSE (K)

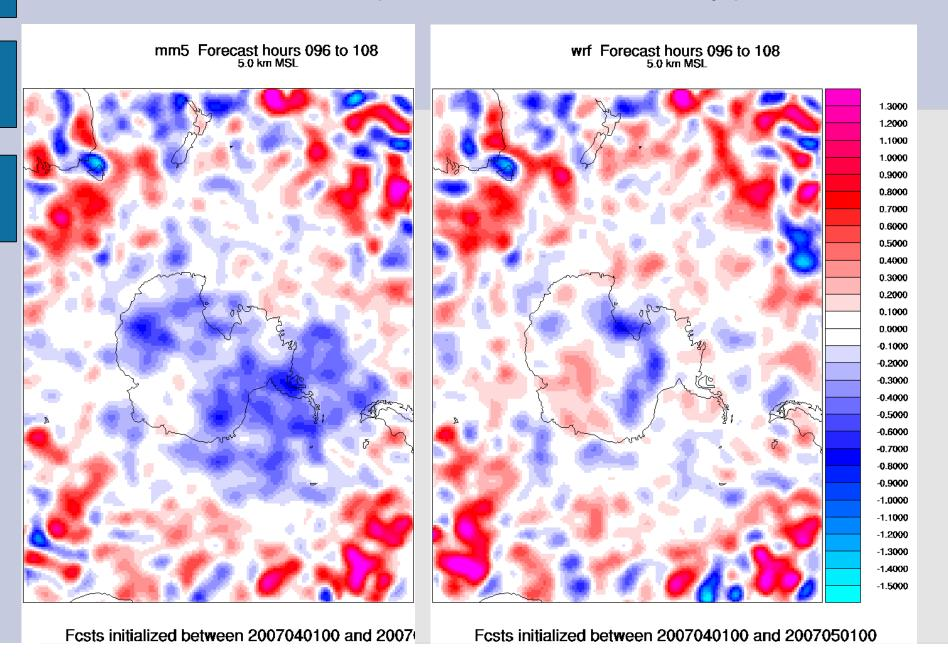


Original WRF

Polar modified WRF

Polar modified MM5

Model error with respect to COSMIC refractivity profiles



Archives of AMPS output

- OSU-BPRC has subset on disk
- NCAR has full archive on Mass Storage System
 - MM5 and WRF model output formats
 - 2001-present: ~ 37 TB
- New subsets on NCAR Mass Storage System
 - GRIB (edition 1) for domains 1 and 2
 - T,Q,U,V,Z at 300,500,850 hPa and selected model levels

1/60

- Other surface variables (e.g.: precip accum)
- 2001-present: ~ 600 GB
- ASCII: time series, profiles at selected points

Future

- End MM5; fully transition to WRF
- Implement polar modifications in WRF
 - Continued development and testing of polar modifications
- Data assimilation advances (D. M. Barker talk)
 - COSMIC GPS occultation refractivities
 - Satellite radiances